site 3884

Ozana 30T 454034 4794602 Altitude 270m

Length: 341m Depth: 14m

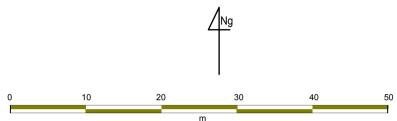
Surveyed mainly to BCRA 5c, May 2013 Juan Corrin & Peter Smith

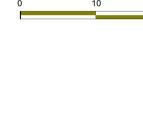
Drawn in Inkscape: Juan Corrin

Matienzo Caves 2013

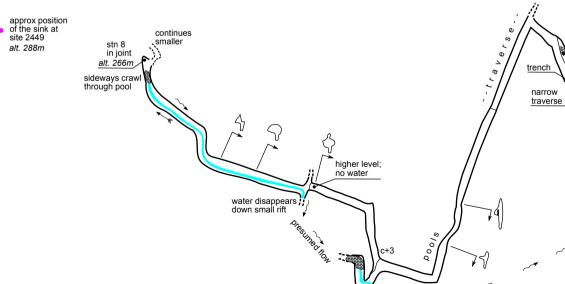
NOTES

Water enters rear of top chamber, sinks through boulders to base of **A** first pitch and again to base of second pitch where the "main" stream is met.





alt. 288m



sandstone sediments at higher level

c-2

higher level oxbow single stal

hole down (to stream?)

